

Government of Western Australia Department of Mines and Petroleum

#### Geology of the Gascoyne Province and preliminary interpretation of deep seismic reflection lines 10GA–CP2 and 10GA–CP3: crustal architecture of the Gascoyne Province

SP Johnson, HN Cutten, IM Tyler, RJ Korsch, AM Thorne, O Blay, BLN Kennett, RS Blewett, A Joly, MC Dentith, ARA Aitken, J Goodwin, M Salmon, A Reading, G Boren, J Ross, RD Costello and T Fomin



Geological Survey of Western Australia

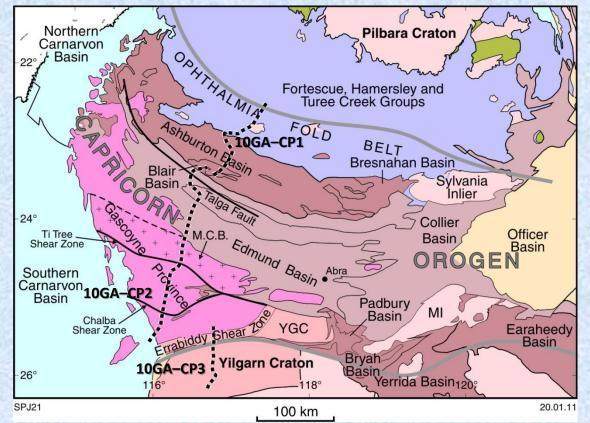
#### Capricorn Orogen



Records the collision of the Archean Pilbara and Yilgarn Cratons to form the **West Australian Craton** 

Capricorn Orogen includes:

 deformed craton margins



 granitic and medium- to high-grade metamorphic rocks of the Gascoyne Province

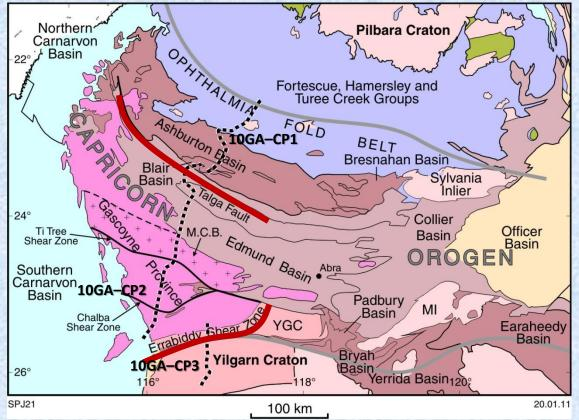
variably deformed Proterozoic sedimentary basins

#### West Australian Craton



Assembled during two distinct and separate events. Three blocks, two collisions and therefore two suture zones.

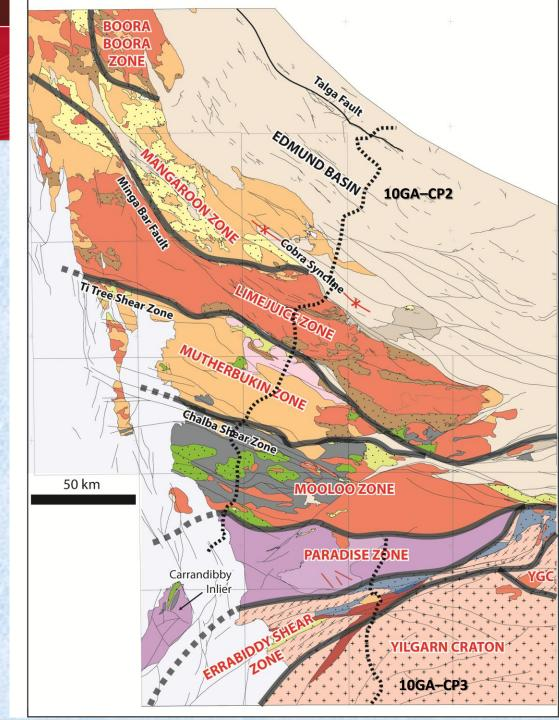
 Collision of the Pilbara
 Craton with the oldest part of the Gascoyne Province
 (Glenburgh Terrane) during the 2215–2145 Ma
 Ophthalmian Orogeny. Suture
 is unexposed – Talga Fault?




 Collision of a combined Pilbara Craton – Glenburgh Terrane with the Yilgarn Craton during the 2005–1950 Ma Glenburgh Orogeny. Suture at the Errabiddy Shear Zone

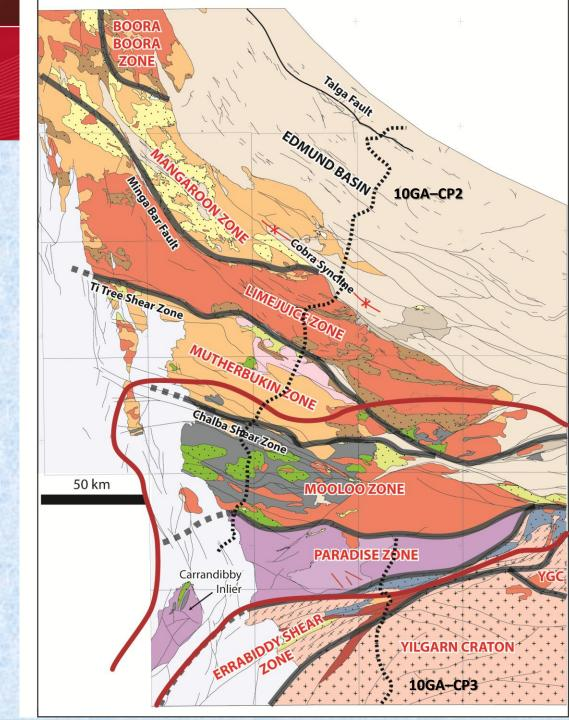
#### **Gascoyne Province**

- Following these collisions, the Gascoyne Province was subject to over one billion years of intracontinental reworking, including deformation, metamorphism and magmatism
- Series of fault or shear zone bounded structural – metamorphic – magmatic corridors



#### **Glenburgh Terrane**





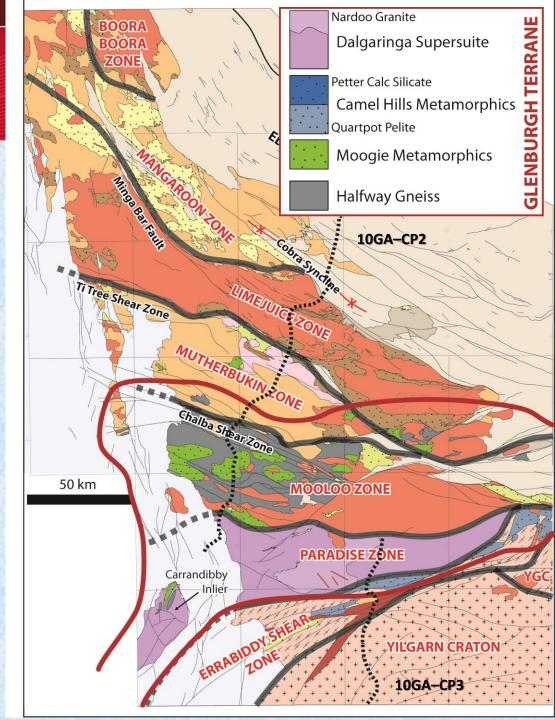
#### **Glenburgh Terrane**

• Heterogeneous granitic gneisses (Halfway Gneiss) that predate both collisions, and which are exotic to the Pilbara and Yilgarn Cratons

Silisiclastic metasedimentary rocks of various age

- Moogie Metamorphics
- Camel Hills Metamorphics

 Intermediate to felsic granitic batholith that formed in a continental margin arc leading up to the collision of the Pilbara
 Craton – Glenburgh Terrane with the Yilgarn Craton (Dalgaringa Supersuite)



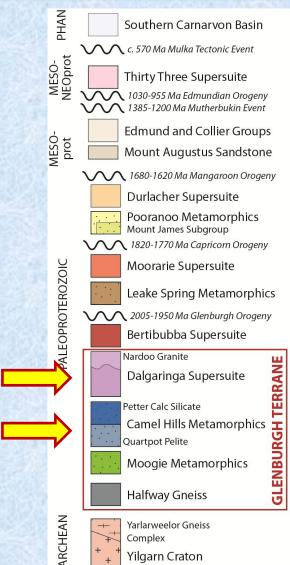
#### PHAN **Halfway Gneiss** Southern Carnarvon Basin c. 570 Ma Mulka Tectonic Event Heterogeneous granitic gneisses (2555–2430 Ma) MESO-NEOprot Thirty Three Supersuite Inherited zircon and Hf-zircon model ages indicate an older 1030-955 Ma Edmundian Orogeny 1385-1200 Ma Mutherbukin Event crustal history as old as 3700 Ma Edmund and Collier Groups MESO-prot Mount Augustus Sandstone Isotopic evolution different to the Pilbara and Yilgarn Cratons 1680-1620 Ma Mangaroon Orogeny SOUTH NORTH **Durlacher Supersuite Pooranoo Metamorphics** Ophthalmian Orogeny foreland basin Mount James Subgroup 1820-1770 Ma Capricorn Orogeny retro-foreland pro-foreland PALEOPROTEROZOIC Moorarie Supersuite Leake Spring Metamorphics Cheela Springs **Beasley River Quartzite** Basalt 2005-1950 Ma Glenburgh Orogeny Fortescue, Hamerslev, Woongarra Rhyolite mafic sills **Turee Creek groups Moogie Metamorphics** Bertibubba Supersuite and dykes Nardoo Granite **GLENBURGH TERRANE** Dalgaringa Supersuite **Pilbara Craton Glenburgh Terrane** Petter Calc Silicate **Camel Hills Metamorphics** Quartpot Pelite **Moogie Metamorphics** + unconformity Halfway Gneiss ARCHEAN Yarlarweelor Gneiss Complex Yilgarn Craton

#### Glenburgh Terrane: an exotic crustal fragment



# Glenburgh Terrane – Yilgarn Craton collision

- Mid- to upper-crustal continental margin arc system that was active leading up to the final suturing of the Glenburgh Terrane with the Yilgarn Craton
- The 2005–1970 Ma Dalgaringa Supersuite are strongly deformed gneisses and granites with continental margin arc affinity
- The Camel Hills Metamorphics are syn-arc silisiclastic (meta)sediments derived from the erosion of older parts of the arc

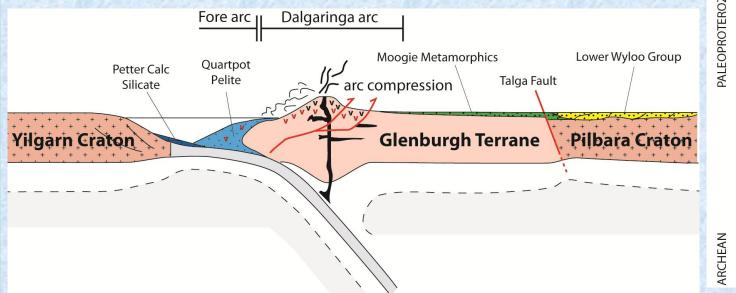


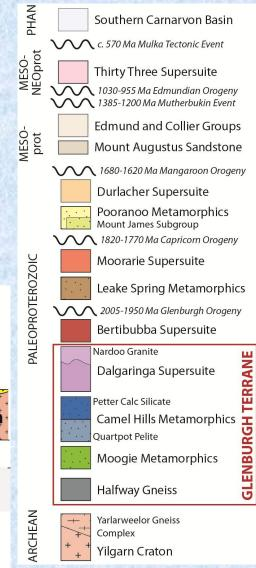
# The Dalgaringa continental margin arc



- Dalgaringa Supersuite intrudes and is tectonically interleaved with the Halfway Gneiss and Moogie Metamorphics
- No intrusions of Dalgaringa age have been identified in the Yilgarn Craton
- Northward subduction under the Glenburgh

Terrane

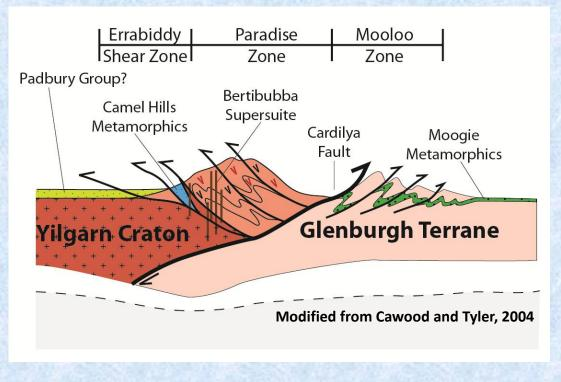


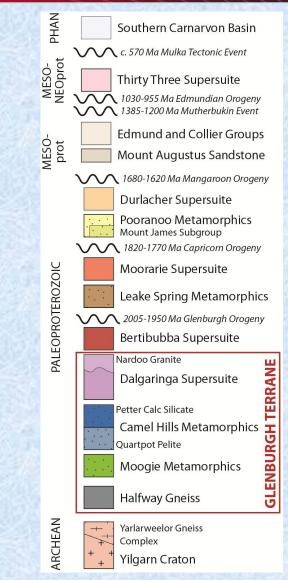




# Collision during the Glenburgh Orogeny

• Constrained by the dating of metamorphic zircon and monazite at **1965–1950 Ma** from high-grade metasedimentary rocks in the collision zone

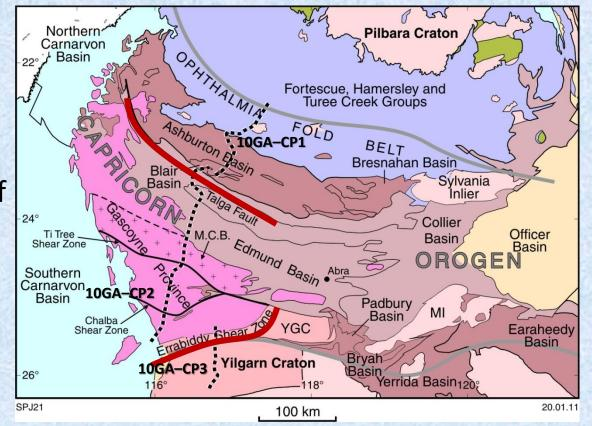




### Principal sutures of the West Australian Craton



Pilbara Craton –
Glenburgh Terrane
suture is unexposed.
MT survey (Selway et al.,
2009) and tomography of
Abdullah (2010) suggest
it is coincident with the
Talga Fault. Steep northdipping structure



• Glenburgh Terrane — Yilgarn Craton suture located at the Errabiddy Shear Zone. MT survey (Selway et al., 2009) suggests moderate south dipping under the Yilgarn Craton

#### Intracratonic orogenies and tectonic events

SO LOAL OF THE SOURCE STATE

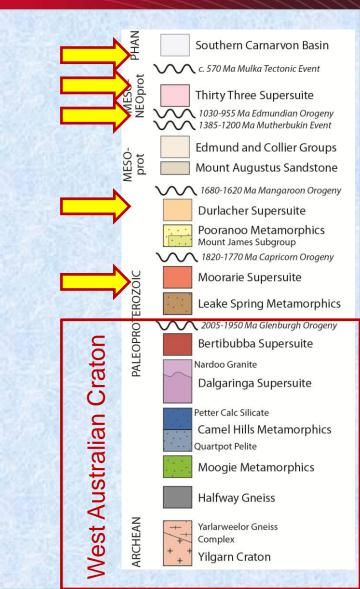
c. 570 Ma Mulka Tectonic Event brittle-ductile reworking

1030–955 Ma Edmundian Orogeny Thirty Three Supersuite greenschist to amphibolite facies modT-LP

1385–1210 Ma Mutherbukin Tectonic Event Sub-greenschist to amphibolite facies modT-LP

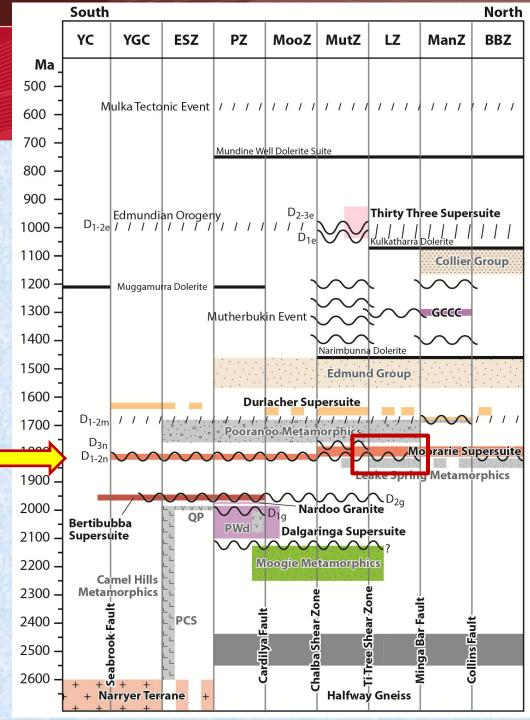
1680–1620 Mangaroon Orogeny Durlacher Supersuite amphibolite to granulite facies HT-LP

1820–1770 Ma Capricorn Orogeny Moorarie Supersuite greenschist to upper amphibolite HT-LP



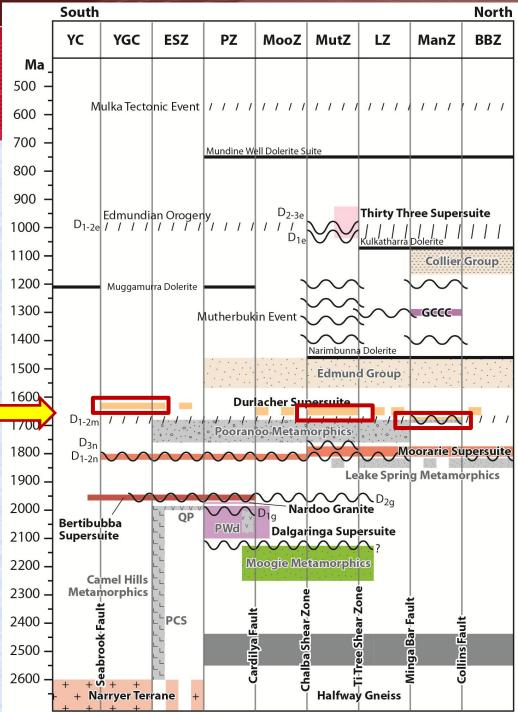
#### 1820–1770 Ma Capricorn Orogeny

- Gascoyne Province-wide orogeny with granitic stocks and intrusions across the entire province
- Metamorphism related thermal effects of granite magmas. Deformation includes compression, folding and faulting
- However, voluminous magmatism was focussed within the Limejuice Zone producing the Minnie Creek batholith
  - gabbro-monzogranite
  - S-type granites although oxygen isotopes of zircon indicate mantle derived component
  - Shape of batholith at depth?



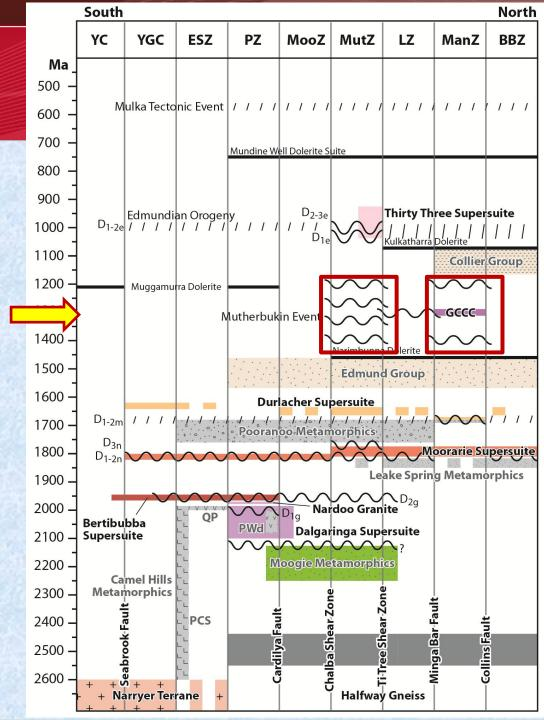
#### 1680–1620 Ma Mangaroon Orogeny

- Punctuated magmatism metamorphism and deformation restricted to Mangaroon Zone
- High-T, granulite facies grade metamorphism at 1680–1675 Ma
  - Contemporaneous sedimentation granite magmatism metamorphism
  - High geothermal gradients
  - thin crust, extensional deformation?
- 1660–1650 Ma granite magmatism in the Mutherbukin Zone
- •1620 Ma intrusion in the YGC
- How are these events linked in the crust?



#### 1385–1200 Ma Mutherbukin T Event

- Deformation, metamorphism and hydrothermal alteration in Gascoyne Province and Edmund Basin
- Mod-T, low-P oblique strike slip with crustal-scale sheath folds
- Intrusion of the Gifford Creek
   Carbonatite Suite significant mantle
   input
- Basement structures extend into the upper crustal Edmund Group as faults
  - Extensive hydrothermal fluid flow
  - Polymetallic Abra deposit
- Mantle-tapping structures? Minga Bar-Minnie Creek-Lyons River Fault?



### 1030–955 Ma Edmundian Orogeny

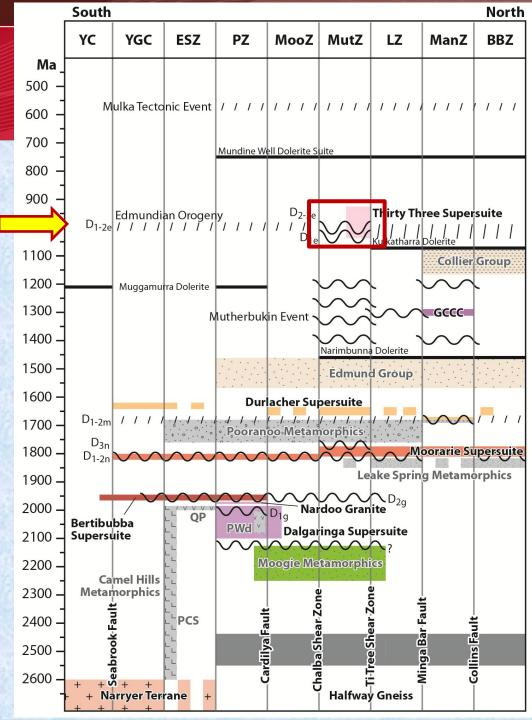
• Deformation in both the Gascoyne Province and Edmund and Collier Basins

• Mod-T, Mod-P metamorphism within a 10–20 km wide corridor along the Ti Tree Shear Zone.

• Leucocratic tourmaline-granites and REE-bearing pegmatites in the basement (Thirty Three Supersuite)

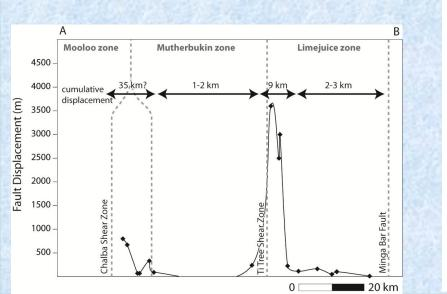
 Major period of open to tight folding, plus faulting in both the Edmund and Collier Basins

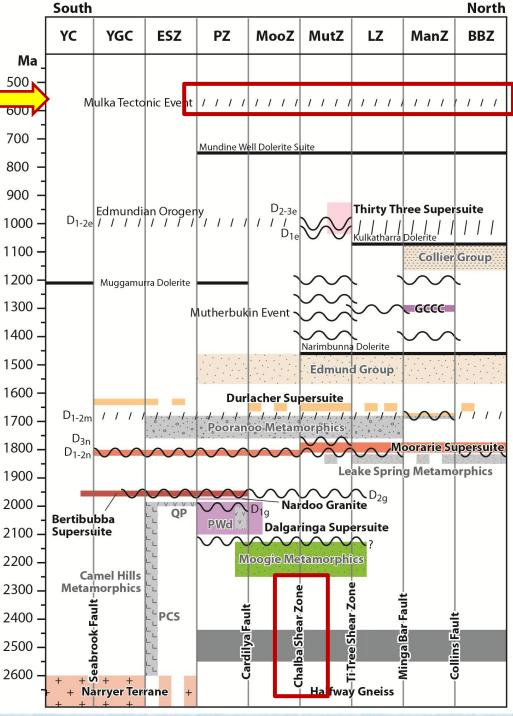
• Crustal thickening with basement – cover detachment ?



#### c. 570 Ma Mulka Tectonic Event

- Network of anastamosing shear zones and brittle-ductile faults
- Dextral strike slip with offsets 10-100m
  - Some faults may have large offsets up to 4km
- Concentrated into discrete corridors such as the Chalba Shear Zone (5–10 km wide)
- Reactivation of older structures





# Preliminary interpretation of seismic lines 10GA–CP2 and 10GA–CP3



• Location and orientation of major terrane-bounding faults, including any potential suture zones


• The depth and shape of the Minnie Creek batholith, and other Proterozoic granite intrusions

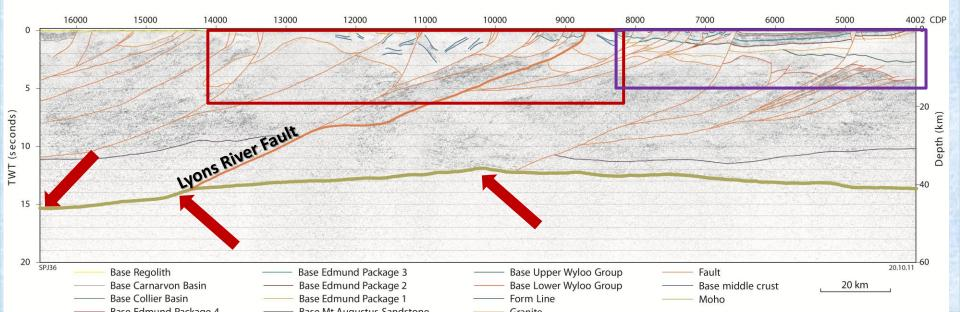
 The deep crustal structure of the Edmund and Collier Basins

Better refine the crustal architecture of the Gascoyne
 Province

# Preliminary interpretation of seismic line 10GA–CP2

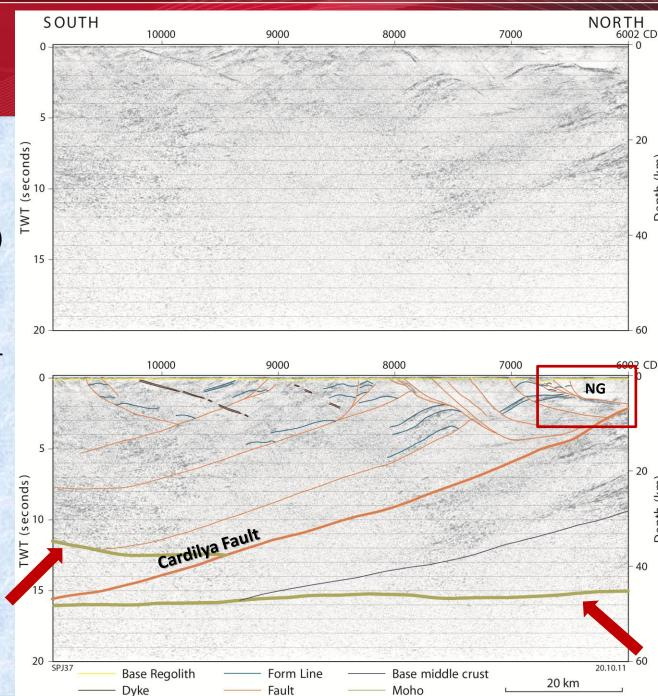






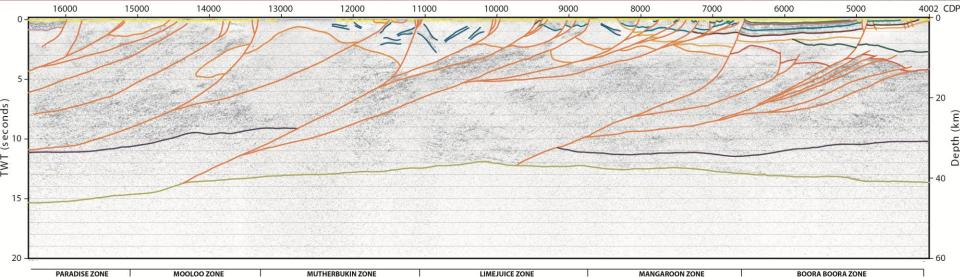
#### 10GA-CP3

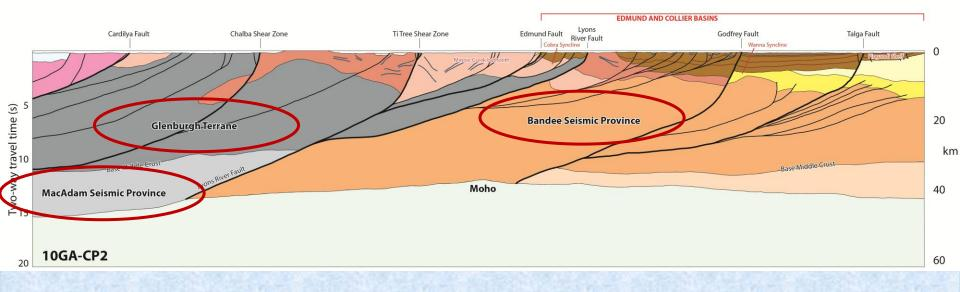
- Moho poorly imaged
- Deep under the Glenburgh Terrane (15.5 s TWT ~ 47 km)
  – tied to line 10GA–CP2
- Shallow under the Narryer Terrane (11 s TWT ~ 33 km) – tied to lines 10GA–YU1 and 11GA-SC1
- •Duplication of Moho by underthrusting
- No resolution of upper crustal units apart from the Nardoo Granite



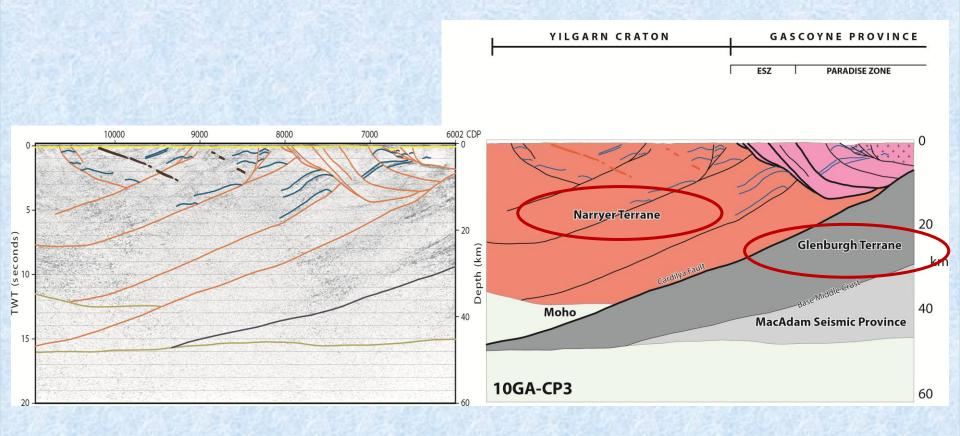
#### Crustal terranes and seismic provinces









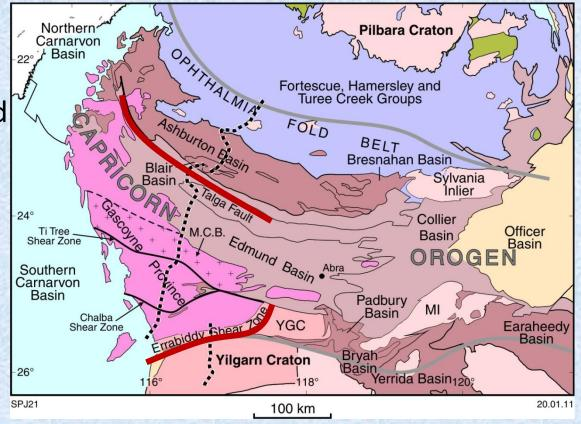


#### Suture zones revisited

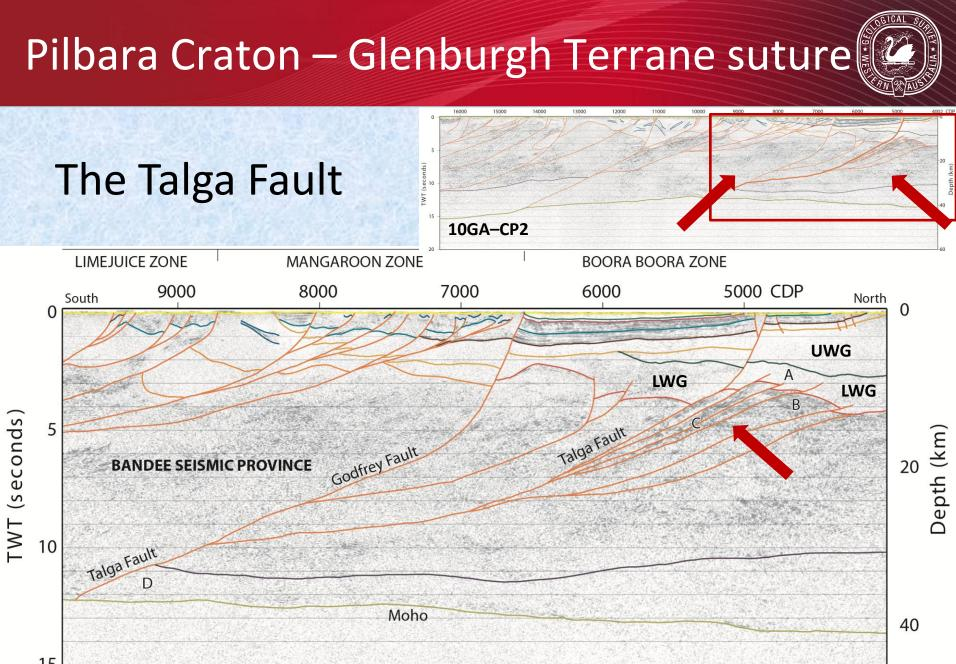


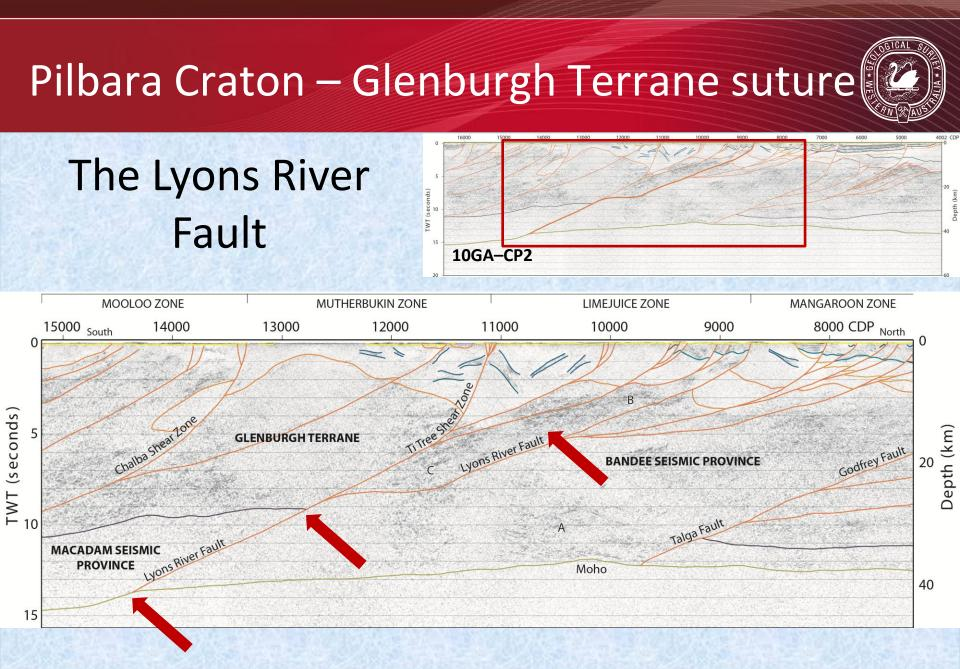
Assembled during two distinct and separate events. Two collisions and two sutures

Collision/accretion of the Pilbara Craton with the oldest part of the Gascoyne Province (Glenburgh Terrane) during the 2215–2145 Ma
Ophthalmian Orogeny
TALGA FAULT



 Collision of a combined Pilbara Craton – Glenburgh Terrane with the Yilgarn Craton during the 2005–1950 Ma Glenburgh Orogeny
 ERRABIDDY SHEAR ZONE

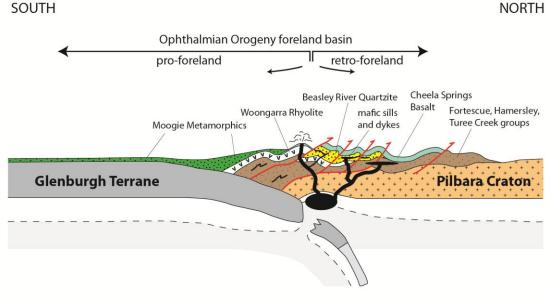


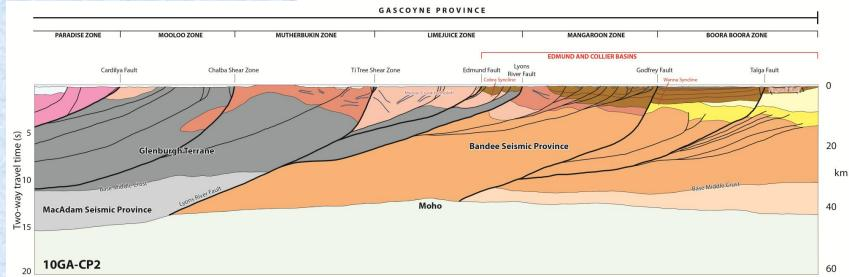


# Implications for the 2215–2145 Ma Ophthalmian Orogeny



- Original geodynamic model is potentially incorrect – southwarddirected subduction
- Reasonably assume some form of magmatic arc leading up to the collision
- Not evident in the southern Pilbara
  Need to be looking in the
- Glenburgh Terrane



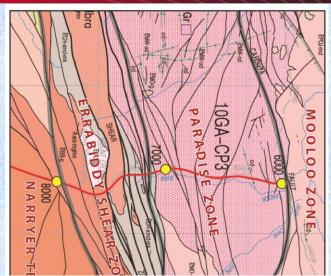


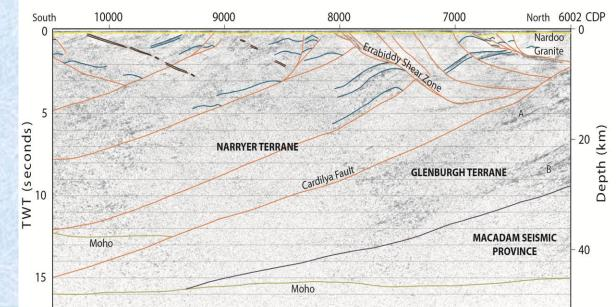
# Glenburgh Terrane – Yilgarn Craton suture



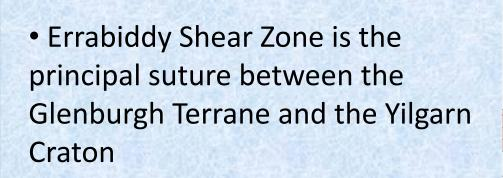
#### The Errabiddy Shear Zone

- Moderately north-dipping imbricate zone
- Intersects the moderately south-dipping Cardilya Fault at 4 s TWT (~12 km)
- Cardilya Fault
   transects the entire
   crust, duplicating the
   Moho
- Strong reflections in the GT indicate high strain zone



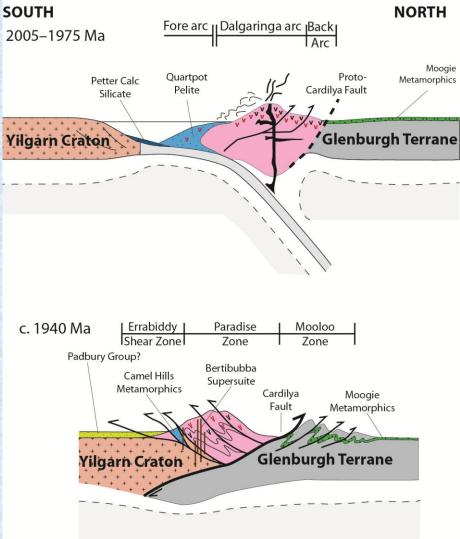


### Errabiddy Shear Zone and Cardilya Fault



- Cut by the Cardilya Fault
- Both related to the collision during the Glenburgh Orogeny

 Proto-Cardilya Fault may have formed in thinned crust in the back arc of the Dalgaringa Arc

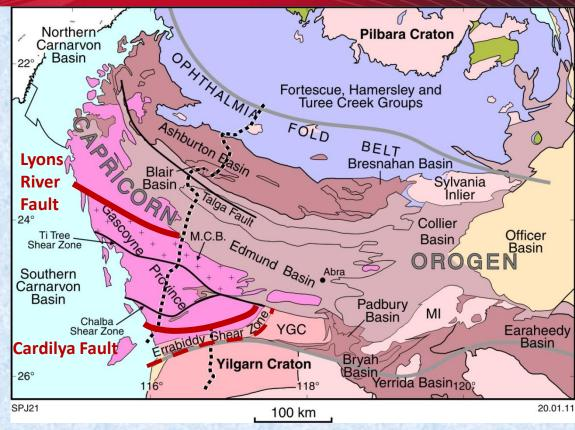


#### **Suture Zones - conclusions**



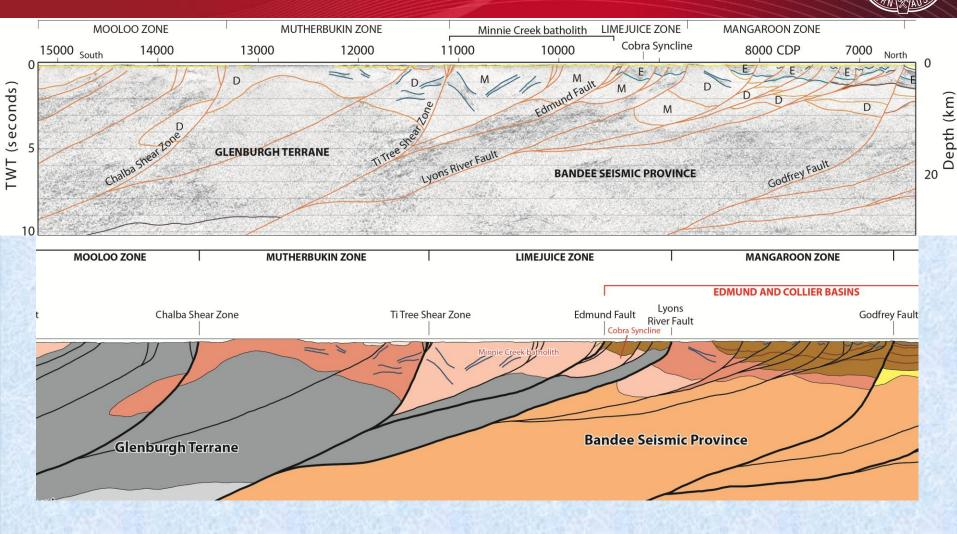
• Three crustal blocks and two suture zones

 Lyons River Fault – Minga Bar Fault – Minnie Creek
 Fault represent the northern suture between
 the Pilbara Craton (Bandee
 SP) and the Glenburgh
 Terrane



• Although the Errabiddy Shear Zone **IS** the principal suture zone between the Glenburgh Terrane and Yilgarn Craton, the Cardilya Fault is the main crustal structure that separates the two

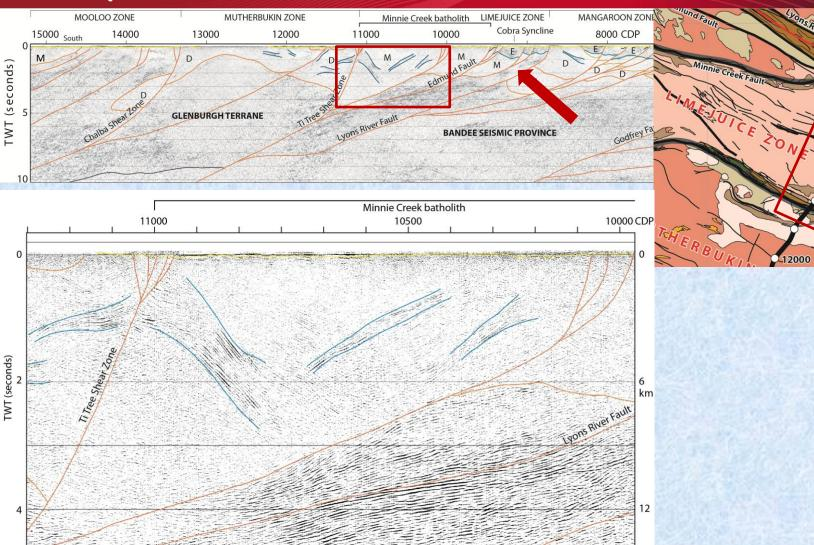
# Batholiths and granite intrusions



# Capricorn Orogeny and Moorarie Supersuite – Minnie Creek batholith

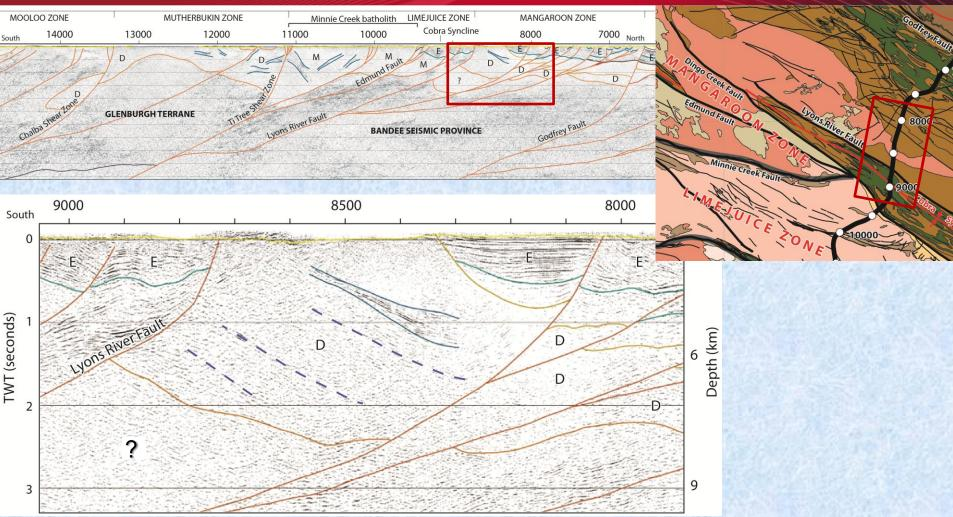


9000



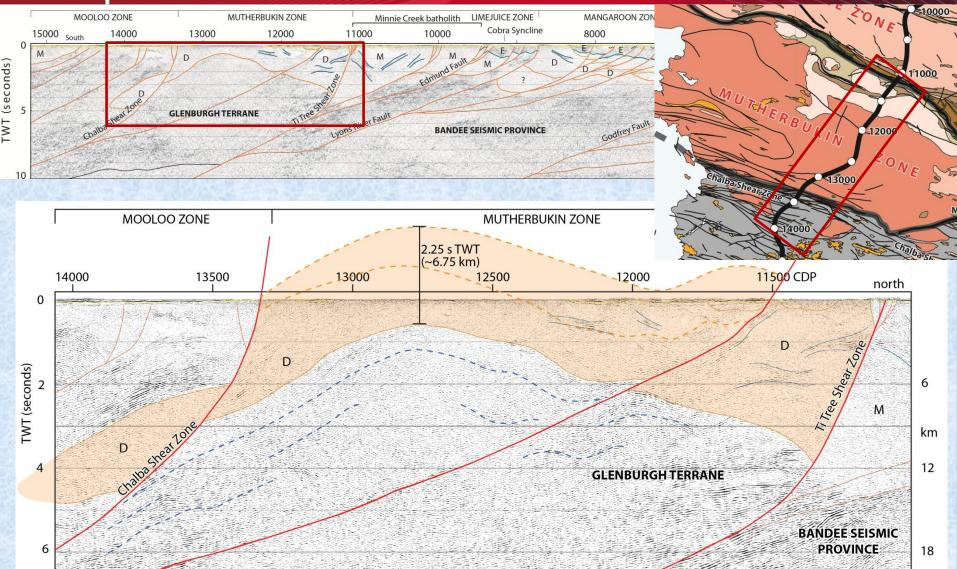
# Mangaroon Orogeny and Durlacher Supersuite – Mangaroon Zone





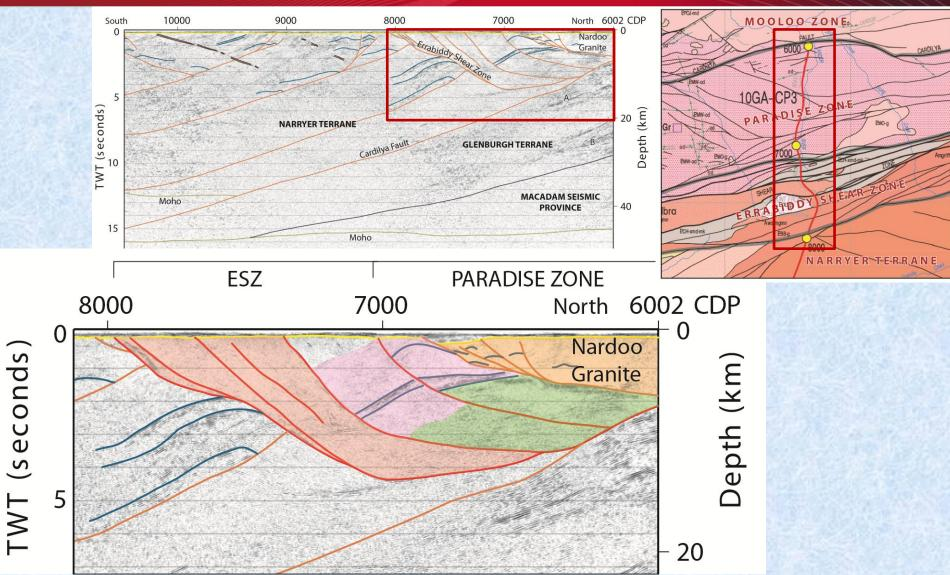
# Mangaroon Orogeny and Durlacher Supersuite – Mutherbukin Zone





# Glenburgh Orogeny and Dalgaringa Supersuite





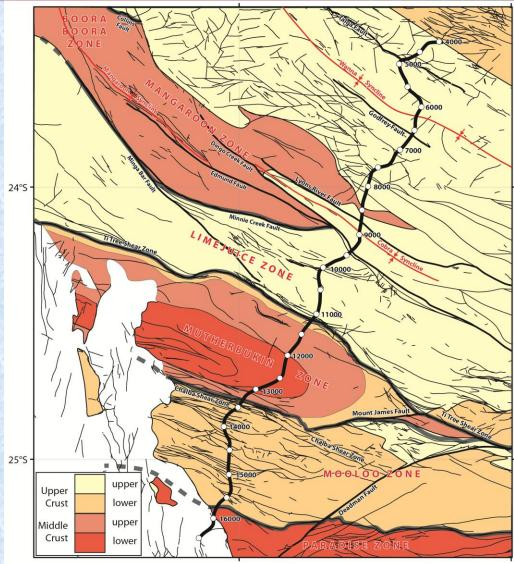
#### Fault reactivation and crustal reworking



• Gascoyne Province zone boundaries are all major crustal-scale faults or shear zones

• Juxtapose rocks from different crustal levels

 To accommodate deformation and metamorphism during punctuated crustal reworking, these faults must have been multiply reactivated

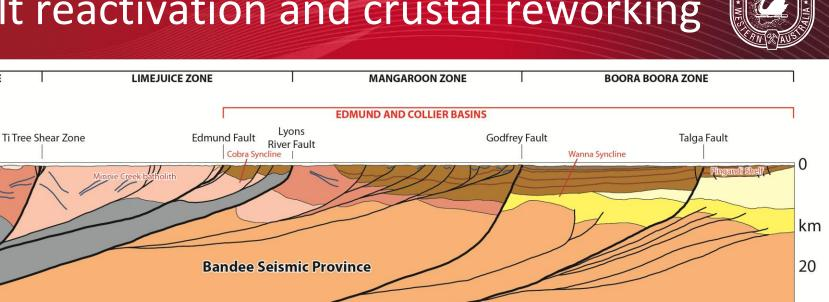


116°E

## Fault reactivation and crustal reworking

MUTHERBUKIN ZONE

~ >



-Base-Middle-Crust

40

**Talga Fault** – Ophthalmian thrust (c. 2200 Ma), Edmund Basin extensional fault (c. 1450 Ma).

Moho

**Godfrey Fault** – Edmund Basin extensional Fault (c. 1465 Ma), Mutherbukin thrust fault (c. 1200 Ma).

Lyons River Fault – Ophthalmian suture zone (c. 2200 Ma), Mangaroon reactivation (c. 1680 Ma), Edmund Basin extensional Fault (c. 1465 Ma), Edmundian/Mutherbukin reactivation (c. 1200 or c. 1000 Ma).

#### **Crustal architecture**



• All major faults and shear zones are principal crustal structures related to the assembly of the West Australian Craton during the Ophthalmian and Glenburgh Orogenies

• Reactivation of these structures during over one billion years of repeated crustal reworking, has controlled the partitioning of tectonometamorphism, granite magmatism and sedimentation into discrete tectonic corridors

• The present-day architecture and post 1950 Ma geological history of the Gascoyne Province has ultimately been influenced by events that took place some 2200 to 1950 million years ago

#### Summary



• The seismic lines have added significant knowledge and understanding of the tectonic evolution of this part of the Capricorn Orogen

 Determined the location and orientation of the major suture zones and crustal structures

 Better understanding of the depth and shape of the Minnie Creek batholith and other Proterozoic intrusions

• Overall, a much more precise understanding of the crustal architecture of the region